# **COMPLIANCE REPORT**

# **OCTOBER 2023 - MARCH 2024**

# QUARRY PROJECT OF Mr. JOVIN GEORGE

KANNUR DISTRICT KERALA

Dt.26-06-2024

The Additional Principal Chief Conservator of Forests (C) Ministry of Environment, Forests & Climate Change, 4<sup>th</sup> Floor, E& F Wing, Kendriya Sadan, Koramangala, Bangalore - 560034

Ref: File No. 01/KNR/2017/DEIAA

Sub :- Environment Clearance - Quarry project at Survey No. 275/1A

in Trippangottur Village, Thalassery Taluk, Kannur District, Kerala – Compliance Report - Second half - Reg.

Respected Sir,

The Quarry (Building stone) project was accorded Environmental Clearance for 3.7556 Ha. by order No. 01/KNR/2017/DEIAA dated 22-05-2017 by District Environmental Impact Assessment Authority, Kannur, Kerala. The compliance report of Second half (October 2023 – March 2024) to the specific and general conditions of the Environment Clearance order is enclosed.

Thanking you,

Yours respectfully,

Mr. Jovin George

Encl: - As Above

### COMPLIANCE REPORT

TO

THE CONDITIONS

**OF** 

**ENVIRONMENTAL CLEARANCE ORDER** 

NO: 01/KNR/2017/ DEIAA

Dated: 22-05-2017

BY

DISTRICT ENVIRONMENT IMPACT ASSESSMENT AUTHORITY (DEIAA)

**FOR** 

BUILDING STONE QUARRY
(MINOR MINERAL MINING) PROJECT

AT

**SURVEY NOS. 275/1A** 

MADATHINAMATTATHIL, PALISSERY, TRIPANGOTTUR VILLAGE, THALASEERY TALUK, KANNUR DISTRICT, KERALA

BY

Mr. JOVIN GEORGE KANNUR DISTRICT

KERALA

# **INDEX**

SI. No.	Particulars	Page No.		
1.	Introduction	7		
2.	2. Compliance Report – Specific conditions – Part A			
3.	Conditions of Health	15		
4.	Compliance Report – General conditions – Part B	18		
5.	Plates	38		
6.	Annexure	50		

# **LIST OF TABLES**

Table No.	Particulars	Page No.
1.	The details of EMC	19
2.	The details of CSR/CER	21
3.	The details of statutory approvals	28

# **LIST OF PLATES**

Plate No.	Particulars	Page No.
1.	Photograph of Board showing blasting time	39
2.	Boundary Pillars	39
3.	Sanitary latrine and urinals	40
4.	Resting Rooms	40
5.	No Smoking Board	41
6.	Photograph of Emergency Contact Numbers	41
7.	Photograph of Avenue Trees	42
8.	Photograph of Magazine	42
9.	Photograph of sign Boards	43
10	Photograph of metallic board	43
11	Photograph of Eco restoration	44
12	Photograph of mining area	44
13	Photograph of Overburden	45
14	Photograph of Solar panels	45
15	Photograph of Green belt	46
16	Photograph of first aid	46
17	Photograph of RWH pond	47
18	Photograph of fencing	47
19	Photograph of siren	48
20	Photograph of access road	48
21	Photograph of de-siltation trap	49
22	Photograph of covered truck	49

# **LIST OF ANNEXURE**

Annexure No.	Particulars	Page No.
1.	Copy of Licensed Person & Form D	51
2.	Copy of Form D	52
3.	Copy of the "Consent to Operate" from Kerala State Pollution Control Board (Renewal)	54
4.	Copy of E C order	56
5.	Copy of Explosive License issued by the Ministry of Commerce & Industry – Petroleum & Explosives Safety Organization (PESO)	57
6.	Copy of License for quarry operations from <i>Gram</i> Panchayath	60
7.	Copy of permit from mining and Geology Dept.	61
8.	Copy of Acknowledgement	62
9.	Result of Air	63
10.	Result of Sound	64
11.	Result of water	65
12	Bill of plants	67

### INTRODUCTION

Quarry project of **Mr. Jovin George** Madathinamattathil, Palissery, Thalassery P.O. is situated at Survey No. 275/1A, Trippangottur Village, Thalassery Taluk, Kannur District, Kerala.

The quarry project was accorded with the Environmental Clearance (EC) by District Environmental Impact Assessment Authority, Kannur on 22-05-2017. As part of general condition No.37 of Environmental Clearance order, half yearly compliance report needs to be submitted by the project proponent. The compliance report of Second half to the specific conditions, health conditions and general conditions of the Environmental Clearance order for the period of October 2023 – March 2024 is being submitted.

**COMPLIANCE REPORT** 

(SPECIFIC CONDITIONS)

**PART A** 

### **PART - A - SPECIFIC CONDITIONS**

01	A mines manager shall be appointed to control ,direct, manage   co	omplied
	and supervise the quarrying operations required under the	
	mines Act ,1952	

AS per the stipulation in EC, to control, direct, manage and supervise the quarrying operations as per the Mines Act 1952 the project proponent has appointed mines Engineer as mines manger. The certificate of Mines engineer is attached as **Annexure No.1** and Form D is attached as **Annexure No 2** for the reference.

02	Health	and	welfare	for	the	persons	employed	shall	be	complied
	implem	ented								

In association with Primary Health Centre of Local Self Government, the project proponent has been conducting health check up for the labours at regular interval. The project proponent is keeping a First aid box in the project site. Other facility of housing, food, water and sanitation is provided by the project proponent.

03	Controlled blasting should be practiced and blasting shall be	Complied
	done only during day time. The mitigate measures for control of	
	ground vibration to arrest the fly rocks and boulder should be	
	implemented.	

The blasting is done in controlled manner by using NONEL technology to reduce ground vibration. All blasting activities are carrying out with the stipulated guidelines of explosive department and other concerned agency. No work will be there in the quarry site at Night. The blasting time in the quarry is fixed at 9.00 am-10.30 am, 2.00 pm- 3.00 pm and 4.00 pm to 5.30 pm. The mitigate measures to arrest ground vibration and fly rock is detailed in General condition No 11. The photograph of the Time showing blasting board is attached as **Plate No. 1.** 

04	Plantation	shall	be	done	which	includes	а	green	belt	of	Complied
	adequate v	width	arou	nd the	minin	g lease	area	exclu	ding	the	

rocky area, along roads, overburden dumps and nonmineralized area by planting suitable native species in consultation with the local DFO/Agriculture department.

To reduce air pollution and to enhance bio diversity value, the project proponent has started to plant various saplings in the project site to develop a green belt around the project area. Avenue tress also planted along the road side to minimise the dust emission. The project has taken the suggestion of agricultural department to plant the native species.

The drains should be regularly de silted and maintained properly check dam and gully checks shall be constructed wherever to required to arrest siltation.de siltation shall be done every year before the onset of monsoon

To arrest the quarry waste entering in to the public drain and stream, the project has constructed De siltation chambers. These chambers are being de silted during summer season regularly.

06	Fencing shall be maintained properly all around the lease area.	Complied
		1

The project proponent has constructed barbed metal wire fencing around the lease area and it is maintained to prevent extraction of minerals from outside of the lease area.

07	The CSR need redrafting with inclusion of felt needs of the	Complied
	locality with special emphasize for implementing ground water	
	recharging water recharging techniques in and at the vicinity of	
	the proposed site.	

The CSR has been redrafted by the project proponent including the ground water recharging techniques. The same was submitted to DEIAA.

08	Appropriates sign boards should be displayed.	Complied
----	---	----------

The appropriate sign boards are installed in the project site like, danger, go slow, blasting time etc.. Photograph of the signboards is provided at **Plate No. 9**.

### O9 The blasting time must be displayed and strictly adhered to.

Complied

The project proponent installed warning alarms as per the stipulation of Explosive department in the quarry site. To aware the labours and general public about the blasting a board containing blasting time has displayed in the project site. The blasting time is fixed at 9.00 am-10.30 am, 2.00 pm- 3.00 pm and 4.00 pm to 5.30 pm on all working days in the quarry. A board containing blasting time is displayed in the project site. The photograph of the Time showing blasting board is attached as **Plate No. 1.** 

### 10 Dust suppression mechanism must be in place.

Complied

In order to reduce the emission of dust in the project site, the project proponent splashes water using the vehicle.

A separate small plot to be maintained in the premise to preserve rare and endemic species. If any, listed in the biodiversity assessment etc.

The project proponent has started to plant various saplings in the project site. The Project has demarcated a small plot to preserve the endemic species near to the lease area.

### 12 The PPV values must be less than 10 mm/sec.

Complied

The project proponent is using controlled blasting by using NoNEL technology. Blasting operations are controlled by a qualified person. Therefore the project proponent can limit the PPV under 10 mm/sec

### 13 The green belt shall be provides around the periphery.

complied

The project proponent has provided Green belt around the project area. This reduces air and noise pollution. This can reduce air and noise pollution. **Plate No. 15** shows the green belt.

Where the height of the bench formed during earlier workings complied exceeds the maximum reach of the excavator engaged for work, such bench height shall be reduced from top to bottom.

The extraction of minerals is being progressed from top to bottom. The maximum height of all benches limited with 5 meters. All mining activities are progressing under the supervision of qualified personals for extraction of minerals by crating benches .

Loose or hanging rock or mineral boulder on the side wall shall be dressed down before engaging persons for work at the bottom of the bench.

The labours works on the bottom bench only after clearing loose minerals form the side wall. The vehicles like JCB, breakers are used to remove the loose or hanging mineral boulders in the project site.

16 Permanent boundary pillars should be fixed by the proponent complied before commencing quarrying

To demarcate the mining area, permanent Boundary pillars were fixed at each bent of the lease area. The photograph of the boundary pillars is provided at **Plate No. 2**.

No quarry blasting to be undertaken and sustained till warning time limit expires and /or when continues 48 hours cumulative rainfall exceeds 8 cm and blasting shall be resumed until 24hrs. of rain free situation arises in the quarry locality based on the evaluation by the revenue officials.

The condition on quarrying operation during unfavourable weather conditions is being complied by the project proponent when such situation arises. No quarry blasting to be undertaken and sustained till warning time limit expires and /or when continues 48 hours cumulative rainfall exceeds 8 cm and blasting shall be resumed until 24hrs.

All waste dumps and topsoil dumps shall be properly stabilized by using coir mats or bio regeneration proper drainage system shall be provides so the water is properly diverted away from the dump slopes with no disturbance to the stability of the slopes.

The waste dumps and topsoil dumps are stabilised by using coir mats or bio regeneration. The drainages are constructed in the project site. This helps to manage the storm water during monsoon season.

All dumps slopes shall be sufficiently stabilized by using complied appropriate species mix of grass. creepers, shrubs &trees. This shall be done in consultation with the forest department and local research institution and experts in stabilization of mine dumps.

The project proponent has planted appropriate grass on the dump to prevent sliding and soil erosion once it is attain its maximum capacity. The overburden and topsoil stacking is progressing in the project site.

Garland drains of at least 2m width shall be provided all along
7.5 m buffer zone to divert the water from entering the quarrying slopes. These drains shall be cleaned every year before the monsoon season.

The project proponent has constructed garland drain to catch the rain water along 7.5 m buffer zone. This can divert the storm water entering the quarrying slopes.

21	The water from the garlands drainage shall directed to the silt	Complied
	settling ponds. The clarified overflow from silt settling ponds	
	shall be directed to a Rain Water Harvesting (RWH) pond before	
	releasing the clarified water to the natural watercourse.	

The water from the garland drainage is directing to the silt settling ponds The clarified overflow from silt settling ponds is being directed to a Rain Water Harvesting (RWH) pond before releasing the clarified water to the natural watercourse.

22	A retaining wall of stone rubbles with wire mesh, of sufficient	Complied
	width and strength (not less than 2m)shall be constructed at the	
	bottom of the slope of the quarry .lease area to arrest any likely	
	roll of boulders during heavy rainfall.	

To protect the loose soil, at the bottom of the slope the project proponent has constructed a retaining wall with stone rubbles. This can prevent sliding and slumping. This has done at appropriate place in the mining area.

# **COMPLIANCE REPORT**

(GENERAL CONDITIONS)

**HEALTH** 

01	First Aid kit provide in the work site. It shall be periodically	Complied
	maintained property. Some labourers shall be trained on First	
	Aid.	

Project proponent has kept first aid box in the project site in order to provide first aid during injuries happen to the labours in the project. The project proponent has given training for the selected labours in the project site to use first aid box. The first aid kit is periodically maintained. Photograph of first aid is attached as **plate no. 16** 

## 02 Whole some drinking water should be provided. Complied

Pure potable drinking water is available at all time for everyone in the project site.

# O3 Premises should be maintained as wet to suppress the dust. complied

To prevent air pollution, the project proponent splashing water on haulage roads and loading and un loading point to reduce the emission of dust

# 04 Sanitary type of latrines and urinals should be provided. Complied

The project proponent gives importance to the sanitary needs of workers in the project site. Therefore the project proponent has given sanitary type of latrine and urinals to every labour in the project site. The photograph showing sanitary type of latrines and urinals are attached as **plate No. 3** 

05	Resting place should be provided for workers.	Complied
----	---	----------

The project proponent has provided adequate rest rooms in the project area to get proper rest to the labours. **Plate No. 4** shows the resting place of workers

06	'No Smoking' board should be exhibited according to COTPA	Complied
	Act.	

The project proponent has displayed No smoking area in the project site. The photograph of the no smoking board is provided at **Plate No. 5.** 

# 07 Work should not be done in night. Complied

The quarrying activities are limited to day time only as per KSPCB guidelines in order to reduce the inconvenience of community. No work activities done during night time. The working time of quarry is at the 7 am to 6 pm.

80	Details of nearest hospitals, shortest route to hospitals and	Complied
	contact no etc. Should be available.	

Details of nearest hospital and its shortest route, Fire station, Police station, etc are available in the project site. **Plate No. 6** Shows the board fixed with Emergency contact numbers

09	Approach roads should be maintained properly.	Complied	
----	---	----------	--

To arrest the dust emission and easy transportation the approach road has been properly maintaining by the project proponent.

# COMPLIANCE REPORT (GENERAL CONDITIONS) PART B

### **PART - B - GENERAL CONDITION**

01	Rain	Water	Harvesting	capacity	should	be	installed	as	per	the	Complied	
	preva	ailing pro	ovisions of K	MBR / KP	BR, unle	ess	otherwise	spe	cified	l.		

### Compliance:

In order to collect rainwater during the time of monsoon season all runoff from the quarry site is collected at the mined out pit. The project proponent has developed RWH ponds in the project site. The water from pond is mainly used for irrigation purposes, watering of plants, wetting of roads and for dust suppression system (mainly sprinklers system). Photograph of RWH pond is attached as **Plate No. 17** 

02	2	Environment Monitoring Cell (EMC) as agreed under the affidavit	Complied
		filed by the proponent should be formed and made functional.	

### Compliance:

To monitor and evaluate the works done under the conditions stipulated in the EC order, the project proponent formed an Environmental Monitoring Cell (EMC) with Mr. Jovin George as head of the monitoring cell. The EMC meeting convenes regularly for a sustainable environment.

Table 1 - Environmental Monitoring Cell (EMC)

SI. No.	Post		Name
1	Head of monitoring cell		Mr. Jovin George
2	Member		C G George
3	3 Member Kadappa Khadar Vali		

03	Suitable avenue trees should be planted along either side of the	Complied
	tarred road and open parking areas, if any, inclusive of approach	
	road and internal roads.	

The project proponent planted various tree saplings and native species in the project site as avenue trees and at parking area. To reduce air and noise pollution, the project proponent has planted various avenue trees along either side of the road. There is natural vegetation including trees, shrubs and climbers to reduce pollution. The photographs of avenue trees planted in the road side are given in **Plate No.7**. the purchase bill of plants is attached as Annexure No. 12

04	Maximum possible solar energy generation and utilization shall be	Complied
	ensured as an essential part of the project.	

### Compliance:

The project proponent has installed solar street lights to maximum possible solar energy generation and utilization. The photograph of solar panel is given in **Plate No.14**.

05	Sprinklers shall be installed and used in the project site to contain	Complied
	dust emissions.	

### Compliance:

To prevent dust emission, sprinklers are installed in the project site. The sprinklers installed in and around the crusher unit. In order to reduce dust emissions from the road while transportation of materials, the project is spraying water on roads during summer season at regular intervals.

06	Eco-restoration including the mine closure plan shall be done at the	Noted
	own cost of the project proponent.	

### Compliance:

The eco restoration and the mine closure plan will be done at the own cost of the project proponent. The project proponent started to plant various saplings in and around the project site.

07	At least 10 percent out of the total excavated pit area should be	Will be
	retained as water storage areas and the remaining area should be	complied

reclaimed with stacked dumping and overburden and planted with indigenous plant species that are eco-friendly, if no other specific condition on reclamation of pit is stipulated in the EC.

### Compliance:

The project proponent will retain 10 percent of total excavated pit as rain water storage area. The remaining area will be reclaimed with stacked dumping of overburden and top soil. As part of its eco – restoration plan, the project will plant indigenous plant species that are eco – friendly on the reclaimed area.

08	Corporate Social Responsibility (CSR) agreed upon by the proponent	Complied
	should be implemented.	

### Compliance:

As part of inclusive growth of the community, the project proponent executes various activities under Corporate Social Responsibility/ Corporate Environmental Responsibility of the firm with the consultation of Panchayath.

<u>Table No.2 – Detail of performed activities under CSR/CER</u>

Date	Activities	Amount
31-10-2024	Eartha charitable trust	1,00,000
03-11-2024	mooriyad sree mangulath bagavathy kave	5,000
04-11-2024	Snehalayam Chartable Trust	1,50,000
08-11-2024	PRM kolavaloor HSS kalossavam	10,000
23-11-2024	Support to Medical assistance to Anil kumar	1,50,000
09-02-2024	Global Science Festival kerala	50,000
10-02-2024	sree kappanayulla parambath gulikkal devasthanm	5,000
	Total	4,70,000

09	The lease area shall be fenced off with barbed wires to a maximum	Complied
	height of 4ft around, before starting of mining. All the boundary	
	indicators (boards, stores, markings etc) shall be protected at all	
	times and shall be conspicuous.	

The project proponent has installed fencing around the area where lease obtained. The complete installation of barbed metal wire fencing around the mining area is with height of 4 ft. All the boundary indicators (boards, stores, markings etc) are being protected at all times. Photograph of fencing is attached as **Plate No. 18** 

10	Warning	alarn	ns ir	ndica	ating the tin	ne o	f blas	sting (to be do	one	at specific	Complied
	timings)	has	to	be	arranged	as	per	stipulations	of	Explosive	
	Departm	ent.									

### Compliance:

As per the stipulation of Explosive department, the project proponent has installed warning alarms in the quarry site. This siren is blown before blasting and after blasting. The blasting timings are displayed in the prominent area by way of caution board. Photograph of warning alarm is attached as **plate No. 19** 

11	Control	measures	on	noise	and	vibration	prescribed	by	KSPCB	Complied	l
	should be	e implemer	nted								

### Compliance:

To reduce noise and vibration, the following measures are adopting in the project site.

- Proper maintenance of machinery and equipments
- ➤ The machineries like breaker and excavator has well sound proof cabin so that the machine operators can work without stress due to the sound.
- Personal protective devices i.e., earmuffs, ear plugs etc. are provided to workers working in high noise areas.
- The mining activity held in day time only.

### **Blast vibrations and control measures**

- Controlled blasting technique is adopted in this project in order to reduce blast vibrations.
- The maximum charge per delay is not more than 10kg to limit the PPV values to 10mm/sec.
- Optimum delay sequence and stem to column ratio is maintaining to minimize the ground vibration intensity.

The project proponent has appointed qualified persons to monitor the mining operations

•	12	Quarrying activities should be limited to day time as per KSPCB	Complied
		guidelines/specific conditions.	

### Compliance:

Quarrying activities are limited to day time only as per KSPCB guidelines. The quarry working time is 7.00 am to 6.00 pm. This will help to limit the sound pollution.

13	Blasting should be done in a controlled manner as specified by the	Complied
	regulations of explosives department or any other concerned agency.	

### Compliance:

The blasting is done in controlled manner by using NoNEL technology. All blasting activities are carrying out with the specified regulations of explosive department. All blasting are under careful supervision of qualified persons. The blasting time is fixed at 9.00 am-10.30 am, 2.00 pm- 3.00 pm and 4.00 pm to 5.30 pm. The photograph of the Time showing blasting board is attached as **Plate No. 1.** 

14	A licensed person should supervise/control the blasting operations.	Complied
----	---	----------

### Compliance:

The project proponent has appointed mines manager in the site to supervise/control exploitation of minor minerals including blasting at the project site. The certificate of licensed person is attached as **Annexure No. 1** and Form D is attached as **Annexure No. 2** 

15	Access roads to the quarry shall be tarred to contain dust emissions	Complied
	that may arise during transportation of materials.	

### Compliance:

To contain dust emissions and for the trouble free transportation of materials, the project proponent is maintaining the access road from the entrance of project site to quarry in good manner. The project splashes water on the road to arrest the dust production during summer season. Photograph of access road is attached as **plate No. 20** 

16	Overburden materials should be managed within the site and used	Complied
	for reclamation of mine pits as per mine closure plan/ specific	
	conditions.	

### Compliance:

The overburden and topsoil need to extract during the time of mining, these natural resources are stored at designated place within the project site. This can be used to restore the exploited area in future.

17	Height of the benches should not exceed 5m, and width should not	Complied
	be less than 5m, if there is no mention is the mining plan/specific	
	conditions.	

### Compliance:

The quarrying activity in the project site is progressing by creating benches of 5m width and 5m height. The formation of benches is under the direction and supervision of competent person. Same is attached as **Plate No. 13.** 

18	Mats to reduce fly rock blast to a maximum of 10 PPV should be	Complied
	provided.	

### Compliance:

The project proponent uses blasting mats. The project proponent is using ordinary delayed detonator, therefore there is no incident of fly rock is happened in the community. The project proponent is also assuring the maximum PPV is under 10 during the time of blasting.

19	Maximum depth of mining from general ground level at site shall not	complied
	exceed 10m.	

### Compliance:

The mining depth does exceed beyond 10 meter from the general ground level.

2	0	No mining	operations should be carried out at places having a	slope	Complied
		greater	than 45 <sup>0</sup> .		

### Compliance:

No mining operation is being carried out with a slope greater than 45°.

21	Acoustic	enclosures	should	be	provided	to	reduce	sound	Complied
	amplificati	ions in addition	on to the	prov	visions of g	reen	belt and	hollow	
	brick envelop for crushers so that the noise level is kept within								
	prescribed standards given by CPCB/KSPCB.								

### Compliance:

To reduce the impact of sound to the labours in the unit, the project proponent has provided ear plugs to the labours. Vegetation around the mining area helps to reduce noise and air pollution. This helps the noise level kept within prescribed standards. The project proponent is trying to enhance the vegetative cover by planting more tree saplings.

22	The	workers	on	the	site	should	be	provided	with	the	required	Complied
	prote	ective equ	ipm	ents	such	as ear r	nuffs	s, helmet,	etc.			

### Compliance:

As part of safety the project proponent has provided adequate Personnel Protective Equipments (PPE) such as helmets, ear plugs, safety belts, glows, etc. to the labours in working site.

23	Garland drains with clarifiers to be provided in the	ne lower	slopes	Complied
	around the core area to channelize storm water.			

The proponent is very conscious to prevent all quarry waste to enter in the public drainage or stream. The project has constructed storm water drains in the lower slopes of the project area for effective management of storm water. This helps to channelize the storm water to the rain water collection pond and the most of the debris will be settled down in the bottom of the pond. Photograph of De- siltation trap is attached as **plate No. 21** 

24	The transportation of minerals should be done in covered trucks to	Complied
	contain dust emissions.	

### Compliance:

All vehicles with loaded materials are going outside as covered trucks to contain dust emissions. Photograph of covered truck is attached as **plate No. 22** 

25	The proponent should plant trees at least 5 times of the loss that has			
	occurred while clearing the land for the project.			

### Compliance:

The project proponent has been planting various saplings in the project area as a compensation of loss of trees while the project is clearing the land for mining. The project proponent is planning to plant more tree saplings in the project site.

2	26	Disposal of spent oil from diesel engines should be as specified	complied
		under relevant Rules/Regulations.	

### Compliance:

A portion of spent oil is being used as lubricant in the project site. The excess used oil sold only to the approved recyclers.

27	Explosives should be stored in magazines in isolated place specified	complied
	and approved by the explosives department.	

As part of safety, Explosives are stored in magazine. The magazine situated in an isolated place specified and approved by the explosives department. The area surrounded to the magazine is fenced with barbed metal wire. **Plate No 8** shows the photograph of the Magazine.

28	A minimum buffer distance of 100m meter from the boundary of the	complied
	quarry to the nearest dwelling unit or other structures, not being any	
	facility for mining shall be provided.	

### Compliance:

To reduce the adverse impact on community life, the norms of Kerala State Pollution Control Board regarding the distance criteria of residences, roads, rivers and worship places is adhered by the project. The distance of the nearest house is 143 meters form the quarry.

29	100 m buffer distance should be maintained from forest boundaries.	Complied
----	--	----------

### Compliance:

The project proponent has left more than 100 meters as buffer distance from the project site.

30	Consent from Kerala Pollution Control Board under Water and Air	Complied
	Act(s) should have been obtained before initiating activity.	

### Compliance:

The project proponent has obtained consent from KSPCB under Water and Air Act(s). The copy of certificate of "Consent to Operate" (Renewal) from Kerala State Pollution Control Board is provided in **Annexure No.3**.

,	31	All	other	statutory	clearances	should	have	been	obtained,	as	Complied
		app	licable	, by proje	ct proponen	its from	the re	especti	ve compet	ent	
		aut	horities	including	that for blasti	ing and s	storage	of exp	losives.		

The certificates obtained from concerned statutory authorities are enclosed in **Annexure No. 3, 4, 5, 6 & 7**. The details are given in **Table No 3** 

TABLE 3 – APPROVALS FROM COMPETENT AUTHORITIES

Name of the Statutory approval	Name of the Statutory authority
Environmental Clearance order	State Environmental Impact Assessment
	Authority, Kerala
"Consent to Operate"	Kerala State Pollution Control Board
Explosive License	Ministry of Commerce & Industry – Petroleum
	& Explosives Safety Organization (PESO)
License for quarry operations	Gram Panchayath
Permit order	Directorate of Mining and Geology

32	In the case of any change(s) in the scope of the project, extent	Noted
	quantity, process of mining technology involved or in any way	
	affecting the environmental parameters/impacts as assessed, based	
	on which only the EC is issued, the project would require a fresh	
	appraisal by this Authority, for which the proponent shall apply and	
	get the approval of this Authority.	

### Compliance:

In case of any change(s) in the scope of the project, the proponent will apply for fresh appraisal to get the Environmental Clearance.

33	The Authority reserves the right to add additional safe guard	Noted
	measures subsequently, if found necessary, and to take action	
	including revoking of the environment clearance under the provisions	
	of the Environmental (Protection) Act 1986, to ensure effective	
	implementation of the suggested safeguard measures in a time	
	bound and satisfactory manner.	

To enhance environmental sustainability and conserve natural resources, the project proponent is willing to add all possible additional safe guard measures subsequently if the authority found necessary.

The stipulations by Statutory Authorities under different Acts and Complied Notifications should be complied with, including the provisions of Wate (Prevention and Control of Pollution) Act, 1974, the Air (Prevention and Control of Pollution) Act 1981, The Environment (Protection) Act, 1986 the public liability (Insurance) Act, 1991 and EIA notification, 2006.

### Compliance:

The stipulated orders and directions under different act and notification including EIA notification is being scrupulously followed. A brief list of various Acts and notifications which are followed by the proponent is given below

- ➤ Kerala Minor Mineral Concession Rules, 2015.
- ➤ Mines Act, 1952
- ➤ Explosive Rules, 2008
- ➤ Kerala Panchayat Raj Act, 1994
- > Water Pollution (Prevention & Control) Act, 1974
- > Air Pollution (Prevention & Control) Act, 1981
- > Environment Protection Act, 1986
- > EIA Notification, 2006 / 2009

35	The project proponent should advertise in at least two local news
	papers widely circulated in the region, one which (both advertisement
	and the newspaper) shall be in the vernacular language informing
	that the project has been accorded Environmental Clearance and
	copies of clearance letters are available with the Department of
	Environment and Climate Change, Govt. of Kerala and may also be
	seen on the website of the Authority at www.seiaakerala.org. The
	advertisement should be made within 10 days from the date of
	receipt of the Clearance letter and the copy of the same signed in all
	pages should be forwarded to the office of this authority as
	confirmation.

### Complied

### Compliance:

An advertisement in two local daily newspapers (English and Malayalam) regarding Environmental Clearance accorded to the quarry project was given within the stipulated period and the copy of the same was submitted at SEIAA Kerala.

A copy of the clearance letter shall be sent by the proponent to concerned Grama/District Panchayath / Municipality / Corporation / Urban Local Body and also to the Local NGO, if any from whom suggestions / representations, if any were received while processing the proposal. The Environmental Clearance shall also be put on the website of the company by the proponent.

Complied

### Compliance:

A copy of the Environment Clearance letter was submitted to the Panchayat Office. The project proponent did not receive any suggestions / representation from anywhere while the processing the proposal. The Acknowledgement of the clearance letter sent to the Panchayt is attached as **Annexure No. 8** 

The proponent shall submit six monthly reports on the status of compliance of the stipulated EC conditions including results of monitored data (both in hard copies as well as by e-mail) and upload the status of compliance of the stipulated EC conditions including results of monitored data on their website and shall update the same periodically. It shall simultaneously be sent to the respective Regional Office of MoEF, Govt. of India and also to the State Environment Impact Assessment Authority (SEIAA) office.

Complied

### Compliance:

The compliance report is being submitted to the District Environmental Impact assessment Authority, Kannur, State Environmental Impact assessment Authority, Kerala and the Regional Office of MoEF&CC Bangalore as Email. The monitoring result is attached as **Annexure No. 9, 10 & 11.** 

38	The details of Environmental Clearance should be prominently	complied
	displayed in a metallic board of 3 ft x 3ft with green background and	
	yellow letters of Times New Roman font of size of not less than 40.	
	Sign board with extent of lease area and boundaries shall be	
	depicted at the entrance of the quarry, visible to the public.	

### Compliance:

The conditions of the environmental clearance prominently displayed in a metallic board of 3 ft x 3 ft with green background and yellow letters of Times New Roman font. **Plate No. 6** is the photograph of the Metallic board. The extent of lease area boundary will depict soon. The photograph of the metallic board is provided as **Plate No. 10** 

39	The proponent should provide notarized affidavit (indicating the	Complied
	number and date of Environmental Clearance proceedings) that all	
	the conditions stipulated in the EC shall be scrupulously followed.	

### Compliance:

An assurance in the form of affidavit was already submitted to DEIAA

40	No change in mining technology and scope of working should be	Noted
	made without prior approval of the SEIAA, No further expansion or	
	modification in the mine shall be carried out without prior approval of	
	the SEIAA, as applicable.	

### Compliance:

At present, the project proponent is not intending to expand the area of mine, technology and scope of working. The project will appear SEIAA for Environment Clearance if the project wants to expand its scope. The mining is progressing as per submitted plan.

41	The project proponent shall ensure that no natural water course	Complied
	and/or water resources shall be obstructed due to any mining	
	operations. Necessary safeguard measures to protect the first order	

streams, if any originating from the mine lease shall be taken.

### Compliance:

There is no such natural water course or thodu is flowing along the project site. The project proponent will ensure the natural runoff of storm water. No stream is originating from the lease area.

Monitoring of Ambient air Quality to be carried out based on the notification 2009, as amended from time to time by the Central Pollution Control Board. Water sprinkling should be increased at places loading and un loading points & transfer point to reduce fugitive emissions.

Complied

### Compliance:

The project proponent has monitored the ambient air quality as per National Ambient Air quality Standard (NAAQS). The project proponent is intending to increase the splashing of water and installed sprinklers at loading, unloading and transfer points. This activity can reduce the fugitive emission.

The top soil, if any, shall be temporarily stored at earmarked site(s) only for the topsoil shall be used for land reclamation and plantation. The Over Burden (OB) generated during the mining operations shall be staked at earmarked dump site(s) only. The maximum height of the dumps shall not exceed 8m and width 20m and overall slope of the dumps shall be maintained to 45°. The OB dumps should be scientifically vegetated with suitable native species to prevent erosion and surface run off. In critical areas, use of geo textiles shall be undertaken for stabilization of the bump. The entire excavated area shall be backfilled. Monitoring and management of rehabilitated areas should continue until the vegetation becomes self-sustaining.

Complied

### Compliance:

The natural resources like top soil and overburden is being stacked in a designated place within the project site. Only topsoil is being used for plantation.

Overburden used for landfill and to construct haulage roads in the mining area. The excess is being stored in a designated place as per the direction of District Environment Impact Assessment Authority (DEIAA), Kannur. The Environment Monitoring Cell monitors the execution of eco restoration.

Catch drains and siltation ponds of appropriate size shall be constructed around the mine working, mineral and OB dumps to prevent run off of water and flow of sediments directly into the river and other water bodies. The water so collected should be utilized for watering the mine area, roads, green belt development etc., The drains shall be regularly de silted particularly after monsoon and maintained properly.

complied

### Compliance:

The project proponent has constructed effective garland drains to catch all the storm water during the time of monsoon season. These channels direct the water to the rain water collection pond. All sediments and silts are settling at the bottom of the pond and only cleared water is letting out. The water from the pond can be used for splashing of water on roads to arrest the dust.

be carries out in critical areas prone to air pollution and having high levels of PM<sub>10</sub> and PM<sub>2.5</sub>, such as haul road, loading an un loading points and transfer points – it shall be ensured that the Ambient Air Quality Parameters confirm to the norm prescribed by the Central Pollution Control Board in this regard.

complied

### Compliance:

The project proponent is regularly checking the pollution of all vehicles in the site and spraying water in critical areas prone to air pollution with the help of vehicle. The project proponent has fixed sprinklers in critical area to reduce the dust emission such as loading and unloading points, haul roads and transfer points. The ambient air quality is monitoring with the help of an approved laboratory.

46	Fugitive dust emission from all the sources should be controlled	complied
	regularly. Water spraying arrangements on haul roads, loading and	
	unloading and at transfer point should be provided and properly	
	maintained.	

### Compliance:

The project proponent splashes water in critical area to reduce the dust emission such as loading and unloading points, haul roads and transfer points. The sprinklers and vehicle for water spraying are properly maintained.

47	Measures should be taken for control of noise levels below 85 dBA in	Complied
	the work environment.	

### Compliance:

The main sound generating activities are the playing of jack hammer, breaker, vehicles and blasting operations. The level noise from all these activities will not go beyond 85dBA. The project proponent has taken appropriate action to reduce the sound by employing possible measures. These are mentioned under the condition number 11. At present all machines and vehicle are properly maintained in the industry.

48	A separate Environmental Management Cell with suitable qualified	Complied
	personal should be set up under the control of a senior executive,	
	who will report directly to the Head of the Organization.	

### Compliance:

To monitor all conditions stipulated in the Environment Clearance and environment Management Plan, the project proponent constitutes an Environment Monitoring Cell with Mr. Jovin George as the head of the Cell.

49	The funds earmarked for environmental protection and CSR activities	complied
	should be kept in separate account and should not be diverted for	
	other purpose. Year wise expenditure should be reported to the State	
	Environment Impact assessment authority (SEIAA) office.	

### Compliance:

The project proponent executes many activities under Corporate Social Responsibility (CSR) for community development. To implement these activities in a good manner, the project proponent has opened an account for keeping the funds earmarked for environmental protection and CSR.

50	The Regional Office of MoEF &CC located at Bangalore shall monitor	Noted
	compliance of the stipulated conditions. The project authorities should	
	extend full cooperation to the officer(s) of the regional Office by	
	furnishing the requisite data/information/ monitoring reports.	

### Compliance:

The project proponent scrupulously follows the condition stipulated in the EC order and keeping all records with a good documentation system. The project proponent will extent all possible cooperation to the officers form regional office of MoEF &CC and can produce all data/information/reports when they are asking for the same.

51	Any appeal against this environmental clearance shall lie with the	Noted
	National Green Tribunal, if preferred within a period of 30 days as	
	prescribed under section 16 of the National Green tribunal Act, 2010.	

There is no appeal against the obtained EC within 30 days after issuance of EC.

52	2	Concealing the factual data or submission of false/ fabricated data	Noted
		and failure to comply with any of the conditions mentioned above may	
		result in withdrawal of this clearance and attract action under the	
		provisions of Environment (Protection) Act, 1986.	

All factual data were submitted at Authority during appraisal of the project.

53	The SEIAA may revoke or suspend the order, for non implementation	Noted
	of any of the specific or this implementation of any of any of the	
	above conditions is not satisfactory. The SEIAA reserves the right to	

alter/modify the above conditions or stipulate any further condition in the interest of environment protection.

### Compliance:

The project proponent is willing to implement the conditions stipulated in the Environment Clearance order. The project can execute all possible measures in the project site for the conservation of environment.

54	The above conditions shall prevail not withstanding anything to the	complied
	contrary, in consistent, or simplified, contained in any other permit,	
	license on consent given by any other authority for the same project.	

### Compliance:

The project proponent gives priority to the conditions stipulated in the Environment clearance Order.

55	This order is valid for a period of 5 years or the expiry date of mine	Noted
	lease period issued by the Govt. of Kerala, whichever is earlier.	

The project proponent has got one year covid extension.

56	The environmental clearance will be subject to the final order of the	Noted
	courts in any pending litigation related to the land or project, in any	
	court of law.	

Court order in connection with the open cast mining will be abide by the project proponent.

57	The mining operation shall be restricted to above ground water table	complied
	and is should not intersect ground water table.	

### Compliance:

The project proponent is following approved mining plan for the extraction of building stones. The project proponent restricts its mining operations above the ground water table.

58	All vehicle used for transportation and within the mine shall have	Complied		
	"PUC" certificate from authorized pollution taking center. Washing of			
	all vehicles shall be inside the lease area.			

### Compliance:

As part of reduce air pollution, the project proponent is monitoring the pollution level of all vehicles playing in the project site. This monitoring conducts only in authorized pollution testing center.

59	Project proponent should obtain necessary prior permission of the	Noted		
	competent authorities for drawl of requisite quantity of surface water			
	and ground water for the project.			

### Compliance:

At present, the need of prior approval is not necessary to draw ground water and surface water for the project.

60	Regular monitoring of flow rates and water quality upstream and	Noted		
	down streams of the springs and perennial nallahs flowing in and			
	around the mine lease area shall be carried out and reported in the			
	six monthly report to SEIAA.			

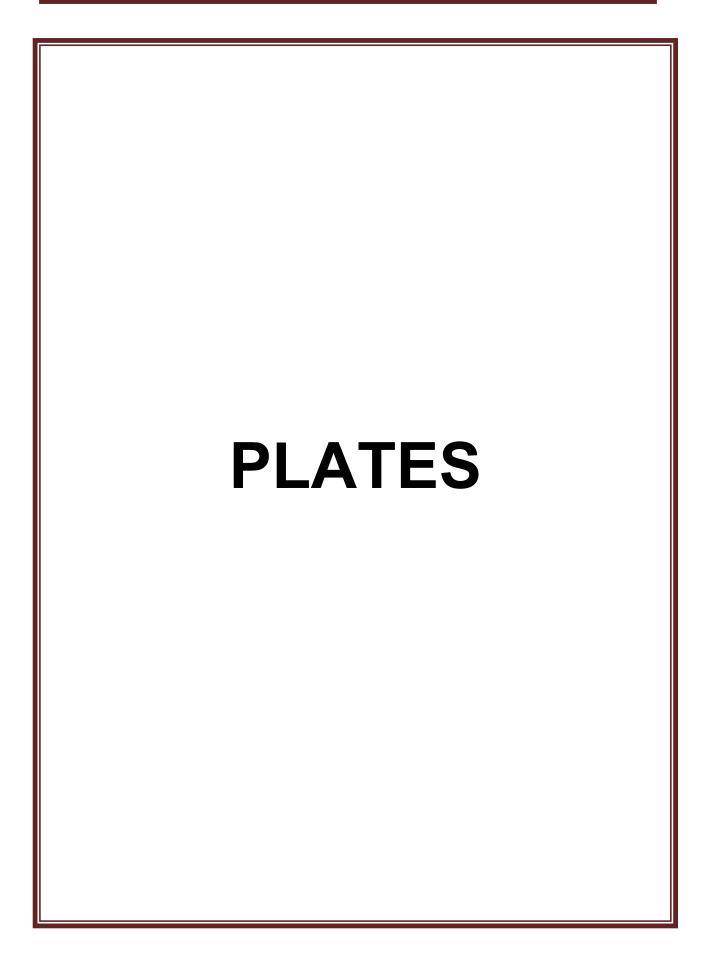
### Compliance:

There is no stream or springs flowing in and around to the mine lease area.

61	Occupational health surveillance programe of the workers should be	complied
	under taken periodically to observe any contractions due to exposure	
	to dust and take corrective measures, if needed.	

### Compliance:

The project proponent has started occupational health surveillance programme in association with Primary Health Center (PHC) of Kerala government for the labours working in mining area and crusher.



## Plate No. 1



Board showing blasting time





**Boundary Pillars** 


Plate No. 3





Sanitary Latrine and Urinals

Plate No. 4





Resting Room

Plate No. 5



No Smoking Board

Plate No. 6



**Emergency Contact Numbers** 

Plate No. 7



Avenue Trees

Plate No. 8



Magazine

Plate No. 9



Sign Boards

Plate No. 10



Metallic Board

Plate No. 11



Eco restoration

Plate No. 12



Photograph of Mining Area

Plate No. 13



Photograph of Overburden

Plate No. 14



Photograph of Fencing

Plate No. 15



Green belt Plate No. 16



First Aid

Plate No. 17



RWH pond Plate No. 18



Fencing

Plate No. 19



Siren Plate No. 20



**Access road** 

Plate No. 21

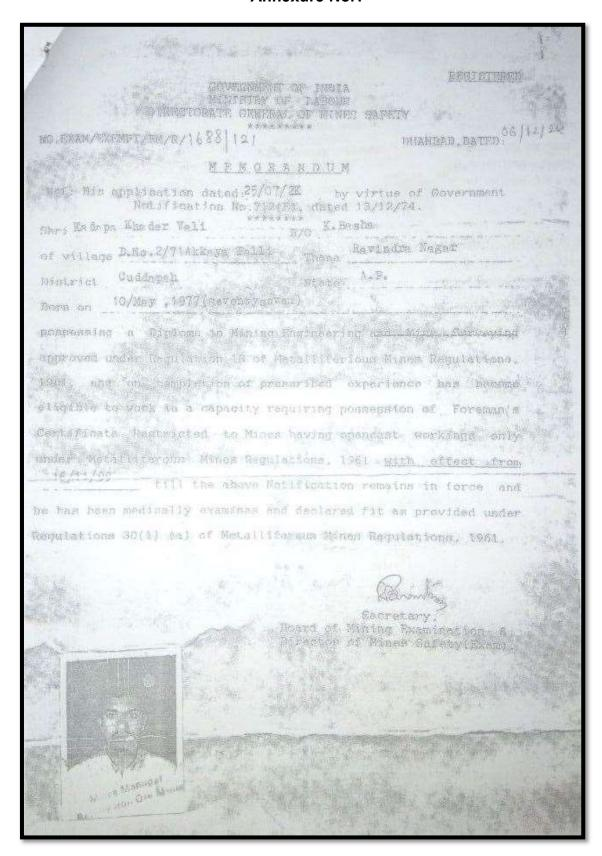


De-siltation trap
Plate No. 22

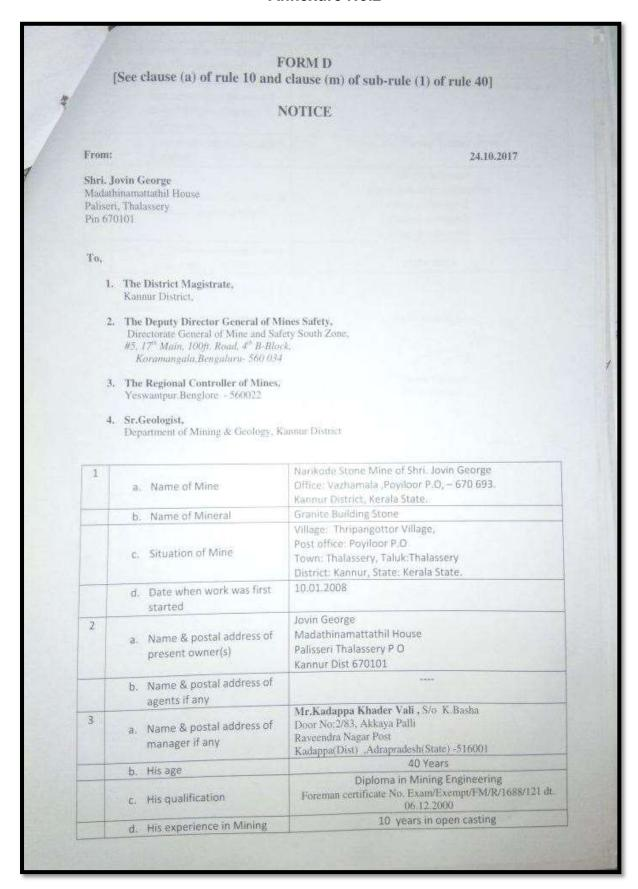


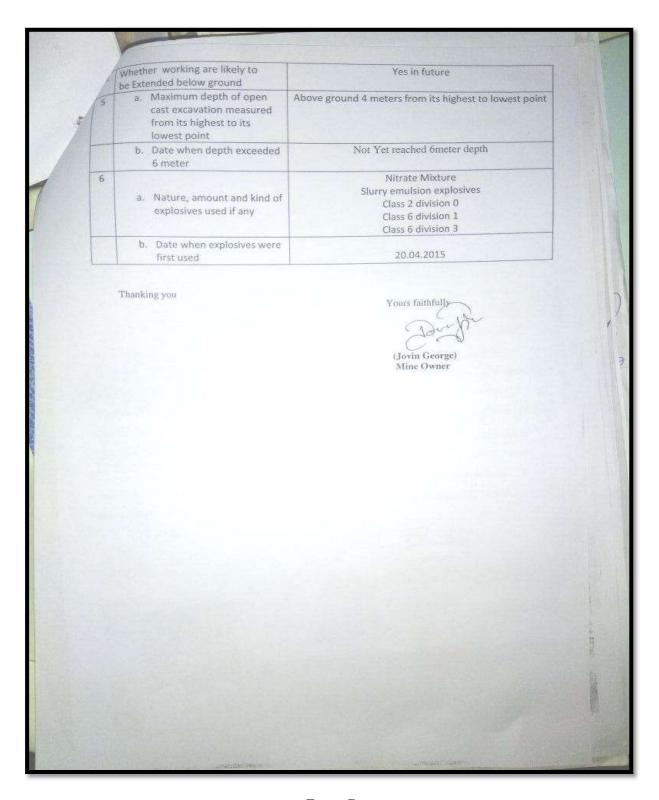
**Covered truck** 





Certificate of licensed Person





Form D



### KERALA STATE POLLUTION CONTROL BOARD

FILE NO. :PCB/KNR/ICE/1915/2014

Date of issue :08/05/2020

### INTEGRATED CONSENT TO OPERATE - RENEWAL

Consent No: PCB/KNR/ICO-R/488/2020

Ref: 1. Consent number: PCB/ KNR/ICO-R/360/2017 dated 23/05/2017

2. Application number:12884720 dated 28/02/2020

The 'Integrated Consent to Operate' issued as per reference above to M/s QUARRY OWNED BY JOVIN GEORGE, PATHIKAL, POYILOOR.P.O, KANNUR DT - 670693 is hereby renewed up to 30/04/2025 and issued to M/s QUARRY OWNED BY JOVIN GEORGE, PATHIKAL, POYILOOR.P.O, KANNUR DT - 670693 The consent(s)/ variation order(s) cited under reference are integral part of this renewal order and this order is subject to the conditions stipulated therein and the following modifications/ additions.

#### I. GENERAL

S.No.	Items	Description
1	1.1 VALIDITY	30/04/2025
2	1.12 FEE REMITTED/YEAR	Rs. 22000/-
3	1.13 TOTAL FEE REMITTED	Rs. 150,800/-
4	1.16 ACTIVITY	QUARRYING OF ROCK IN 3.7556 HECTARES
5	1.14 CAPITAL INVESTMENT	Rs. 9,389,000/-

### II. Stack Details

Stack No.	Source of	Emission	Stack Height above		Control
	Emission	Rate(Nm3/Hr)	Ground Level(In Meters)	Roof Level(In Meters)	Equipment

### III. CONDITIONS

- 2.2 Application for the renewal shall be submitted before 28/02/2025.
- 2.6: If any statement in the affidavit furnished along with the renewal application is found false, the consent

Page1

issued will be revoked and further prosecution will be launched against the unit.

- 3.5 The particulate matter (PM 10) at the boundary of the premise shall not exceed 100 microgram/m3.
- 3.6 The particulate matter (PM 2.5) in ambient air at the boundary shall not exceed 600 microgram/m3.
- 4.2 Permanent fence made of wire mesh shall be provided and maintained along boundary of the approved quarry area.
- 4.6 There shall be a minimum distance of 50 m from the boundary of the quarry to the nearest residence, places of worship, railway tine, bridge, river, lake, public building and road having public transport system.
- 4.12 After completion of quarrying, the land may be reclaimed as per the mining plan approved by the Department of Mining and Geology.
- 4.13 This consent is issued subjected to Environmental Clearance 04/2017 by District Environmental Impact Assessment Authority, Kannur No.01/KNR/2017/DEIAA Dated 22/05/2017 valid up to 21/05/2022.
- 4.14 This consent is valid only when the Environmental Clearance is valid.

All other conditions of the Integrated Consent to Operate issued as per reference above remain unchanged.

ANITA KOYAN Digitally signed by ANITA KOYAN Date: 2020.05.08 10:56:59 +05'30'

DATE:08/05/2020

SIGNATURE & SEAL OF ISSUING AUTHORITY **ENVIRONMENTAL ENGINEER** 



JOVIN GEORGE, MADATHINAMATTATHIL HOUSE, PALISERI, THALASSERY.P.O., THALASSERY, KANNUR DT - 670101

- 1. This digitally signed document is legally valid as per the Information Technology Act 2000
- 2. For verifying this document please go to krocmms.nic.in and search using date of issue/name of the unit/Application Number in "Consent Granted Applications" link in the home page of the Board's Online Consent Management and Monitoring System.

Copy of Consent form PCB



Validity expires on 21.05.2022

## Proceedings of the District Environment Impact Assessment Authority

Present: Sri.Mir Mohammed Ali I.A.S, Chairman; Sri. O Jayarajan I.F.S (Rtd), Member ;Sri.Suneel Pamidi.I.F.S, Member and Sri. P.. Gangadaran, Member Secretary.

Sub: DEIAA- Environmental clearance for the proposed Quarry project of Sri.Jovin George, Madathinamattathil, Palissery, Thalassery.P.O. for an area of 3.7556Hectares in Survey No. 275/1A of Tripangottur Village, Thalassery Taluk, Kannur District

### DISTRICT ENVIRONMENTAL IMPACT ASSESSMENT AUTHORITY, KANNUR

No. 01/KNR/2017/DEIAA

Dated, ,22/05/2017, Kannur

Ref: 1. Online Application dated 17/01/2017 Sri.Jovin George, Madathinamattathil, Palissery, Thalassery.P.O.

- Minutes of the 3<sup>rd</sup> meeting of DEAC held on 17/03/2017.
   Minutes of the 5<sup>th</sup> meeting of DEAC held on 04/05/2017.
   Minutes of the 6<sup>th</sup> meeting of DEIAA held on 19/05/2017.

### **ENVIRONMENTAL CLEARANCE NO. 04/2017**

Sri.Jovin George, Madathinamattathil, Palissery, Thalassery.P.O. vide his application received on 17/01/2017, has sought Kannur District ,Kerala Environmental Clearance under EIA Notification, 2006 for the quarry project of an for an area of 3.7556Hectares in Survey No. 275/1A of Tripangottur Village, Thalassery Taluk, Kannur District . The project comes under Category B, Activity 1(a), (i) as per the Schedule of EIA Notification 2006 and as per O.M. No. L-11011/47/2011-IA.II (M) dated 18th May 2012 of Ministry of Environment and Forests. It is further categorized as Category B2 as per the O.M. No. J-13012/12/2013-IA-II (I) dtd. 24.12.2013 of Ministry of Environment and Forests, since the area of the project is below 25 hectares. As per gazette no notification SO 190(E)dtd 20/01/2016, Government of India and GO(Ms)no.05/2016/Envt Dtd 04/04/2016, Govt: of Kerala DEIAA and DEAC constituted for considering the applications for environmental clearance less than 5 hectares in individual cases and 25 hectares in cluster

The proposed project site falls within Latitude: 11°47'50.59"N to 11°47'59.02"N and longitude 75°40'41.61"E to 75°40'51.60"E". The land area consists of 3.7556hectares, which is private land. The land use classification as per revenue records is

Page 1 of 5

Copy of Environmental Clearance



भारत सरकार | Government of India वाणिज्य और उद्योग मंत्रालय | Ministry of Commerce & Industry

पेट्रोलिंग्स तथा विस्फोटक सुरक्षा संगठन (पेसी) | Petroleum & Explosives Safety Organisation (PESO) पूर्व नाम-विस्फोटक विभाग | Formerly- Department of Explosives केन्द्रीय भेयन, ब्लाक सी-2, तीसरी मंजिल | Kendriya Bhavan, Block C-2, 3rd Floor CSEZ पी.ओ.कक्कानाड कोच्ची | CSEZ PO Kakkanad Dist. Ernakulam Ernakulam 682037 फोन (Phone):- 2427286 | फेक्स (Fax):- 2427276

ई-मेल Email: dycceernakulam@explosives.gov.in

संख्या (No.): E/SE/KL/22/18(E85231)

दिनांक (Date): 07/02/2019

सेवा में | To,

JOVEN GEORGE.

Modathinamattathil House, Palisseri, Thalassery P.O., Thalassery, Kannur, Town/Village - Palisseri District-KANNUR, State-Kerala, Pincode - 670101

= 8 FEB 2019

विषय :

Survey No.275/1A, ग्राम Tripangottur, जिला KANNUR, राज्य Kerala में विस्फोटक के मैगजीन में उपयोग के लिए कब्जा हेत् विस्फोटक नियम, 2008 के अंतर्गत LE-3 में जारी अनुजाति सं E/SE/KL/22/18(E85231) के नदीनीकरण संदर्भ में।

Subject:

Possession for Use of of Explosives from magazine situated at Survey No.:275/1A, Tripangottur, Dist. KANNUR, Kerala -Licence

No.: E/SE/KL/22/18(E85231) granted in Form LE-3 of Explosives Rules, 2008 - Renewal regarding

महोदय | Sir,

आपका उपर्युक्त विषय पर पत्र संख्या Nil दिनांक 30/01/2019 का संदर्भ ग्रहण करें। विस्फोटक नियम, 2008 के अंतर्गत प्ररूप LE-3 में जारी अनुजिस दिनांक 31/3/2024 तक नवीनीकृत कर इस पत्र के साथ भेजी जा रही है।

Reference to your letter No.: Nil dated: 30/01/2019, the subject licence duly renewed upto 31/3/2024 and issued in Form LE-3 of Explosives Rules, 2008 is forwarded herewith.

अनुजित के आगामी नवीकरण हेतु कृपया निम्नितिखित दस्तावेज दिनांक 31/03/2024 से पहले **इस कार्यालय** को भेजे जाएं. For further renewal of licence, please submit the following documents so as to reach this office on or before 31/3/2024.

 प्ररूप आरई-। में विधिवत पूर्ण एवं हस्ताक्षरित आवेदन। Application in Form RE-1 duly filled in and signed.

 एक से पाँच वर्ष के अनुजाति शुल्क का बैंक ड्राफ्ट। बैंक ड्राफ्ट किसी भी राष्ट्रीयकृत बैंक के नाम आहरित, संयुक्त मुख्य विस्फोटक नियंत्रक, चेन्नई के पक्ष में चैन्नई में देय हों।

Licence fees for one to five years in the form of demand draft drawn on any Nationalized Bank in favour of Jt. Chief Controller of Explosives, Chennai payable at Chennai.

 अन्मोदित प्लान के साथ मूल अनुजित। Original licence with approved plan.

कृपया इस संबंध में विस्फोटक नियम, 2008 के नियम 112 का भी संदर्भ ग्रहण करें। In this connection, please also refer to Rule 112 of Explosives Rules, 2008.

विस्फोटकों के क्रय हेतु आरई-11 में मांगपत्र (इंडेंट) आपूर्तिकर्ता को दिया जाए और उसी की एक प्रति इस कार्यालय को भेजी जाएं (आतिशबाजी गोदाम के लिए लागू नहीं )।

Indent for purchase of explosives shall be placed in RE-11 with the supplier and copy of the same shall be sent to this office. (Not applicable for fireworks store house)

कृपया विस्फोटकों की त्रैमासीक विवरणी हर तिमाही के अंत में आरई-7 में प्रस्तुत की जाएं । विवरणी इस कार्यालय के कार्यालय में आगामी तिमाही के 10 तारीख से पहले पहुंच जानी चाहिए (आतिशबाजी गोदाम के लिए लागू नहीं ) | Please submit quarterly returns of explosives in RE-7 at the end of every quarter so as to reach this office by 10th of the succeeding quarter. (Not applicable for fireworks store house)

सभी व्लास्टिंग आपरेशन एक सक्षम द्वारा की जाएगी जो उपरोक्त नियमों के तहत एक वैध शाँट फायर प्रमाणपत्र धारक हो। हालांकि, खान अधिनियम 1952 के अधीन आने वाले खानों में ब्लास्टिंग आपरेशन करने वाले ब्लास्टर की योग्यता उसी अधिनियम से निर्धारित हो। All blasting operations shall be carried out by a competent person holding a valid shot firer's permit granted under above rules. However, blasting operations in mines coming under the purview of the Mines Act 1952, the blaster shall have qualifications prescribed in the regulations framed under the said Act.

आपके खाते में रूपए 700/- की राशि शेष हैं जो इस संदर्भ को उद्दुत करते हुए भविष्य के संव्यवहार में समायोजित की जा सकती हैं । An amount of Rs. 700/- balance is in your credit, which may be utilized for future transaction by quoting this reference.

भवदीय | Your's faithfull

(आर.वेणुगोपाल | Dr. R.Venugopal)

5प मुख्य विस्फोटक नियंत्रक | Deputy Chief Controller of Explosives

Deputy Chief Controller of Explo roller of Explosives लम Ernakulam

प्रतिलिपि प्रेषित | Copy Forwarded to:

1. ज़िला मजिस्ट्रेट (District Magistrate), KANNUR (Kerala)- सूचना के लिए (for information.)

उप मुख्य विस्फोटक नियंत्रक | Deputy Chief Controller of Explosives

कोच्ची | Ernakulam

(अधिक जानकारी जैसे आवेदन की स्थिति, शुल्क आदि के लिए हमारी वेबसाइट http://peso.gov.in देखें.) (For more information regarding status, fees and other details please visit our website http://peso.gov.in)

### अनुजित प्ररूप एल. ई.-3 | LICENCE FORM LE-3

(विस्फोटक नियम, 2008 की अनुसूची 4 के भाग 1 के अनुच्छेद 3(क) से (घ) देखिए।) (See article 3(a) to (d) of Part 1 of Schedule IV of Explosives Rules, 2008)

वयोग के लिए एक समय पर वर्ग 1,2,3,4,5 या वर्ग 7 के विस्फोटक या किसी मैगजीन में वर्ग 6 के विस्फोटक रखने के लिए अनुजिस

Licence to possess: (c) for use, explosives of class 1, 2,3,4,5,6 or 7 in a magazine

अनुनि सं. (Licence No.) : E/SE/KL/22/18(E85231) वार्षिक फीस रुपए (Annual Fee Rs): 2400/-

1. Licence is hereby granted to

JOVIN GEORGE (প্রতিমানী / Occupier : JOVIN GEORGE), Madathinamattathil House, Palisseri, Thalassery P.O., Thalassery, Kannur, Town/Village - Palisseri, District-KANNUR, State-Kerala, Pincode - 670101

को अनुज्ञप्ति अनुदत्त की जाती है।

2. अनुजिसिधारी की प्रास्थिति | Status of licensee : Individual

3. अनुज्ञप्ति निम्नलिखित प्रयोजनों के लिए विधिमान्य है। possess for use of Nitrate Mixture, Safety Fuse, Electric and/or Ordinary Detonators, े के उपयोग के लिए

Licence is valid only for the following purpose.

अनुजिस विस्फोटकों के निम्निलिखित किस्मों, प्रकार और मात्रा के लिए विधिमान्य है।

Licence is valid for the following kinds and quantity of explosives: -- (ক) (a)

क्र Sr. No.	नाम और विवरण Name and Description	वर्ग और प्रभाग Class & Division	उप-प्रभाग Sub-division	मात्रा किसी एक समय में Quantity at any one time
1	Nitrate Mixture	2.0	0	125 Kg.
	Safety Fuse	6.1	0	2000 Mtrs
3.	Electric and/or Ordinary Detonators	6,3	0	3000 Nos.

(ख) किसी एक कलैंडर मास में खरीदे जाने वाले विस्फोटक की मात्रा [अनुच्छेद 3(ख) और (ग) के अधीन अनुज्ञिस के लिए] (b) Quantity of explosives to be purchased in a calendar month[applicable for licence under article 3(b)

as above.

25 times

and (c)1:

- 5. निम्निखित रेखाचित्र (रेखाचित्रों) से अनुज्ञप्त परिसर की पुष्टि होती है। है। The licensed premises shall conform to the following drawing(s): . दिनांक (Dated) 05/03/2015
- 6. अनुजिस परिसर निम्निलिखित पते पर स्थित हैं। The licensed premises are situated at following address:

Survey No. 275/1A , যাम (Town/Village) : Tripangottur জিলা (District) KANNUR য়াড়্ম (State) पुलिस थाना (Police Station) : Kolavalloor Kerala पिनकोड (Pincode) 670693 फैक्स (Fax)

दूरभाष (Phone) 9447485245 ई. मेल (E-Mail) 7- अनुज्ञिस परिसर में निम्नलिखित सुविधाएं अंतर्विष्ट हैं।

: Two cemented magazines

The licensed premises consist of following facilities.

- 8. अनुज्ञप्ति समय समय पर यथासंशोधित विस्फोटक अधिनियम, 1884 और उनके अधीन विरचित विस्फोटक नियम, 2004 के उपबंधो, शर्तों और अतिरिक्त शर्तों और निम्निलिखित उपाबध्दों के अधीन रहते हुए अनुदत्त की जाती है।

  The licence is granted subject to the provision of Explosives Act 1884 as amended from time to time and the Explosives Rules, 2008 framed there under and the conditions, additional conditions and the following Annexures.
  - उपर्युक्त क्रम सं. 5 में यथा कथित रेखाचित्र (स्थान, सिन्नमीण संबंधी और अन्य विवरण दर्शित करते हुए)।
     Drawings (showing site, constructional and other details) as stated in serial No. 5 above.
  - अनुजिस प्राधिकारी व्याररा हस्ता क्षिरित इस अनुजिस की शर्ते और अतिरिक्ति शर्ते।
     Conditions and Additional Conditions of this licence signed by the licensing authority.

3. द्री प्ररूप DE-2 | Distance Form DE-2.

a

यह अनुजिस तारीख 31 मार्च 2019 तक विधिमान्य रहेगी। This licence shall remain valid till 31st day of March यह अनुजित, अधिनियम या उसके अधीन विरचित नियमों या अनुसूची V के भाग 4 के प्रति निर्दिष्ट सेट-VII के अधीर तथा उपवर्णित इस अनुजिति की शर्तों का अधिक्रमण करने या यदि अनुजित परिसर योजना या उससे संलग्न उपबंध मे दर्शित विवरण के अनुरूप नहीं पाए जाने पर निलंबित या प्रतिसंहत की जा सकती है, जहां वह लागू हो। This licence is liable to be suspended or revoked for any violation of the Act or Rules framed there under or the conditions of this licence as set forth under Set VIII, wherever applicable, referred to in Part 4 of Schedule V or if the licensed premises are not found conforming to the description shown in the plans and Annexure attached hereto. तारीख | The Date - 05/03/2015 उप मुख्य विस्फोटक नियंत्रक | Dy. Chief Controller of Explosive Ernakulam Amendments: Amendment of Quantity of Explosives/Monthly Purchase Limit dated: 15/03/2016 Amendment of Quantity of Explosives/Monthly Purchase Limit dated: 15/01/2018 Amendment of Quantity of Explosives/Monthly Purchase Limit dated: 08/08/2018 Amendment of Quantity of Explosives/Monthly Purchase Limit dated: 23/10/2018 Transfers: Change in Licensee Name/Address/Status dated: 10/07/2017 नवीनीकरण के पृष्ठांकन के लिए स्थान Space for Endorsement of Renewal नवीकरण की तारीख समाप्ति की तारीख अनुजापन प्राधिकारी के हस्ताक्षर और स्टाम्प Date of Renewal Date of Expiry Signature of licensing authority and stamp 07/02/2019 31/03/2024 Dy. Chief Controller of Explosives, Ernakulam Deputy Chief Controller of Explosives कानूनी चेतावनी : विस्फोटकों को गलत ढंग से चलाने या उनका दुरूपयोग विधि के अधीन गंभीर दांडिक अपराध होगा। Statutory Warning: Mishandling and misuse of explosives shall constitute serious criminal offence under the law.

Copy of Explosive license



Copy of license from Gram Panchayat

## PROCEEDINGS OF THE DIRECTOR OF MINING & GEOLOGY

- Sub: Mining & Geology Mines & Minerals Minor Minerals Granite Building Stone Quarrying Lease to Shri. Jovin George, Madathinamattathil House, Palisseri, Thalassery. P. O, Kannur District - 670 101 -sanctioned - orders - issued.
- Ref. 1. Application dtd. 21/02/2017 from Shri. Jovin George, Madathinamattathil House, Palisseri, Thalassery. P. O, Kannur District 670 101
  - 2. Letter No. DOC/M-5353/2016 dtd. 30/08/2016 from the Geologist, District Office, Kannur 3. Pro.order. No. 01/KNR/2017/DEIAA dtd. 22/05/2017 of the District Environment Impact
  - Assessment Auhority, Kannur, Kerala
    4. Kerala Minor Mineral Concession Rules, 2015.

No. 409/2017-18/8825/M3/2016/DMG

Dated, Thiruvananthapuram 04/10/2017

### ORDER

A quarrying lease is granted to Shri. Jovin George, Madathinamattathil House, Palisseri, Thalassery. P. O, Kannur District – 670 101 to quarry Granite (Building Stone) over an area of 3.7556 Hectares of land comprised in Re - Sy. No. 275/1A of Tripangottur Village, Thalassery Taluk, Kannur District for 12 (Twelve) years from the date of execution of the quarrying lease deed under the Kerala Minor Mineral Concession Rules, 2015 and as per the survey map issued by the Tahsildar, Thalassery and the approved Mining Plan and environmental clearance submitted by the applicant subject to the under mentioned conditions.

- Royalty is payable to Government as per Rule 32 of the Kerala Minor Mineral Concession Rules, 2015 in respect of minor mineral quarried and moved out of the quarry subject to revision from time to time on the basis of amendments to the schedule I of the said Rules.
   Dead rent is realizable under 40(1)(d) of the said rules with a schedule I of the said Rules.
- 2. Dead rent is realizable under 40(1)(d) of the said rules subject to revision from time to time on the basis of amendments to the schedule II of the said rules.
- Surface rent realizable under 40(1)(e) of the said rules will be equal to the land revenue
  assessed by the Revenue Department subject to revision from time to time on the basis of
  the land revenue.
- The lessee shall execute a quarrying lease deed within a period of six months from the date of this order in form 'H' as per Rule 43 of the Kerala Minor Mineral Concession Rules, 2015.
- 5. The lessee shall also deposit an amount of Rs 10,000/- (Rupees Ten Thousand only) per hectare as security deposit for the observance of the terms and conditions of the lease before the deed is executed as per rule 42 of the said rules. The lessee shall commence quarrying operation only after the deed is executed and registered.
- 6. The quarrying area shall be demarcated and boundary stones fixed at the lessee's expenses before execution of the quarrying lease deed.
- The lessee shall not win and dispose of any type of dimension and decorative stones from the area over which the quarrying lease has been sanctioned on the strength of this order.
- 8. The production of Granite (Building Stone) from the area covered under this grant shall be restricted to 1,40,000 Metric Tonnes per year.
- 9. (i) The lessee shall erect a notice board in Malayalam at a prominent place with a minimum size of 1 metre X 1.5 metres in a metallic board near to the entrance of the quarry to the effect that it shall contain the name and address of the permit holder, mineral concession number and date, the mineral to extracted, permit number and date and its date of expiry, (if any), etc.
- (ii) The lessee shall erect a warning board with danger sign regarding operation of the quarry,
   100 metres away by the side of the road leading to it.
- The lessee shall fence the lease area before the commencement of the quarrying operation for preventing accidents by failing of human beings, animals, vehicles or any materials into

7

Copy of Lease

The Secretary, Tripangottoor Panchayat, Thalassery Taluk, Kannur District, Kerala. Dt. 29/05/2017

Sub:- Environmental Clearance (E.C.) - Proposed Quarry Project at Re-Survey No. 275/1A, Tripangottur Village, Tripangottur Panchayat, Thalassery Taluk, Kannur District, Kerala - Submission of the E.C. Order - Compliance to the condition of Environment Clearance - Reg.

Respected Sir,

- This refers to the Environmental Clearance obtained to the proposed Quarry Project at Re-Survey No. 275/1A, Tripangottur Village, Tripangottur Panchayat, Thalassery Taluk, Kannur District, Kerala vide Order No. 1/KNR/2017/DEIAA dt. 22/05/2017.
- We hereby submit a self attested copy of the Environment Clearance Order No. 1/KNR/2017/DEIAA dt. 22/05/2017. This is in compliance to the condition of the E.C. Order.

Kindly acknowledge the receipt of the same.

Thanking you,

Yours respectfully,

Jovin George

Encl: As above

For Secretary Triprangottoor Grama Panchaya P. O. Kallikkandi-670 693

Copy of Acknowledgement



### TEST REPORT

Test Report No: 231219/R033	Date: 23-12-2023	Page 1 of 1

CUSTOMER DETAILS				
Mr. Jovin George				
Customer Name & Address	Madathinamattathil House			
	Palissery,Thalassery			
	Kannur District.			
Customer Reference	Test Request date: 18-12-2023			

SAMPLE DETAILS				
Product Category	Atmospheric Pollution	Sample Code	231219/8033	
Sample Name	Ambient Air	Sample Received on	19-12-2023	
Sample Conditions at Receipt	Fit for Analysis	Test Commenced on	20-12-2023	
Sampled by	Lab Authorized Sampler	Test Completed on	22-12-2023	

DETAILS OF SAMPLING					
Sampling Location	South West Boundary, Narikottumala	Date of Sampling	18-12-2023		
Sampling Procedure	SEAAL/ENL/GEN/SOP/02	Humidity	67 %		

	SAMPLIN	G SITE DETAILS		
Survey No.	Survey No. 275/1 A			
Village	Thripangottor	Taluk	Thalassery	
District	Kannur	State	Kerala	

TEST RESULTS-CHEMICAL DISCIPLINE						
SL NO	PARAMETERS	TEST METHOD	UNIT	RESULT	KSPCB LIMIT	
1	Particulate matter,PM <sub>10</sub>	IS 5182 (Part 23): 2006	μg/m³	45.6	100 (Max)	
2	Particulate matter ,PM <sub>2.5</sub>	IS 5182 (Part 24): 2019	μg/m³	23.4	60.0 (Max)	
3	Sulphur dioxide as SO <sub>2</sub>	IS 5182 (Part 2): 2001	μg/m³	<4.00	80.0 (Max)	
4	Oxides of Nitrogen as NO <sub>2</sub>	IS 5182 (Part 6): 2006	μg/m³	<4.00	80.0 (Max)	

\*\*\*End of Report\*\*\*

Nesny A.K. Chemist Checked by



Laiju P.N.
Laboratory Head

Authorized Signatory

The results are related only to the samples submitted for analysis and this test report shall not be reproduced except in full, without the written approval of the laboratory.

### Standards Environmental & Analytical Laboratories

Approval: "A" Grade Laboratory approved by Kerala State Pollution Control Board.

'Standards' Bldg. No: 338/A,B,C,D,E (Behind BPCL Petrol Pump), Edayar, Muppathadam P.O., Ernakulam Dist.-683 110
Tel. 0484-2546660, 93872 72402, 90743 41443, Web: www.sealabs.in, E-mail: seaalab@gmail.com

### Result of ambient air

# **Standards**

### TEST REPORT

Test Report No: 231219/R034	Date: 23-12-2023	Page 1 of 1	
-----------------------------	------------------	-------------	--

CUSTOMER DETAILS				
	Mr. Jovin George			
Customer Name & Address	Madathinamattathil House			
	Palissery, Thalassery			
	Kannur District.			
Customer Reference	Test Request date: 18-12-2023			

DETAILS OF MONITORING					
Product Category	Atmospheric Pollution	Sample Code	231219/S034		
Sample Name	Ambient Noise	Monitoring Commenced on	18-12-2023		
Test Method	IS 9989:1981	Monitoring Completed on	19-12-2023		
Monitoring Location	North Side Boundary, Narikottumala	Monitored by	Lab Authorized Sampler		

SAMPLING SITE DETAILS					
Survey No.	275/1 A		10 0		
Village	Thripangottor	Taluk	Thalassery		
District	Kannur	State	Kerala		

	MONITORING RESULTS - Leq						
TIME	RESULTS dB(A)	TIME	RESULTS dB(A)	TIME	RESULTS dB(A)		
06:00	38.3	14:00	51.4	22:00	37.1		
07:00	41.1	15:00	51.7	23:00	36.1		
08:00	45.4	16:00	52.9	24:00	38.7		
09:00	49.0	17:00	53.3	01:00	39.4		
10:00	51.4	18:00	47.8	02:00	39.1		
11:00	54.5	19:00	44.2	03:00	39.8		
12:00	51.7	20:00	40.3	04:00	38.7		
13:00	51.0	21:00	39.8	05:00	40.5		

Sl. No.	PARAMETERS	UNIT	RESULT
1	Ambient Sound Level (Leq) Day Time	dB(A)	49.8
2	Ambient Sound Level (Leq) Night Time	dB(A)	39.1

Remarks:

\*\*\*End of Report\*\*\*





Laiju P.N.
Laboratory Head
Authorized Signatory

The results are related only to the samples submitted for analysis and this test report shall not be reproduced except in full, without the written approval of the laboratory.

Standards Environmental & Analytical Laboratories

Approval: "A" Grade Laboratory approved by Kerala State Pollution Control Board.

'Standards' Bldg. No: 338/A,B,C,D,E (Behind BPCL Petrol Pump), Edayar, Muppathadam P.O., Ernakulam Dist.-683 110 Tel. 0484-2546660, 93872 72402, 90743 41443, Web: www.sealabs.in, E-mail: seaalab@gmail.com

### **Result of Noise level**

# **Standards**

### TEST REPORT

Test Report No: 231219/R035	Date: 23-12-2023	Page 1 of 2
-----------------------------	------------------	-------------

CUSTOMER DETAILS				
	Mr. Jovin George			
	Madathinamattathil House			
Customer Name & Address	Palissery,Thalassery			
	Kannur District			
Customer Reference	Test Request Date: 18-12-2023			

SAMPLE DETAILS					
Product Category	Water	Sample Code	231219/S035		
Sample Name	Surface Water	Sample Received on	19-12-2023		
Sample Description by Customer	Stream Water	Temperature @ Receipt	26°C		
Sample Conditions at Receipt	Fit for Analysis	Test Commenced on	20-12-2023		
Sample Quantity& Packing	2 L &125 ml in a Plastic Bottle	Test Completed on	22-12-2023		
Information Provided by Customer	1100	Sampled by	Not Drawn by Laboratory		

SAMPLING SITE DETAILS					
Survey No.	275/1 A	0100			
Village	Thripangottor	Taluk	Thalassery		
District	Kannur	State	Kerala		

TEST RESULTS- CHEMICAL DISCIPLINE						
S1. No.	PARAMETERS	TEST METHOD	UNIT	RESULT	Requirement as per Acceptable Limit of IS 10500: 2012	
1	Colour	IS 3025 (Part 4): 1983	Hazen	1	5 (Max)	
2	Odour	IS 3025 (Part 5): 2018	222	Agreeable	Agreeable	
3	Turbidity	IS 3025 (Part 10): 1984	NTU	<0.10	1.0 (Max)	
4	pH	IS 3025 (Part 11): 1983		6.85	6.50-8.50	
5	Conductivity	IS 3025 (Part 14):1984	μS/cm	106	55747	
6	Total Dissolved Solids	IS 3025 (Part 16): 1984	mg/L	68.5	500 (Max)	
7	Total Hardness as CaCO <sub>3</sub>	IS 3025 (Part 21): 2009	mg/L	32.0	200 (Max)	
8	Calcium as Ca	IS 3025 (Part 40): 1991	mg/L	8.00	75 (Max)	





all muyas

Remya B.
TM-Biological
Authorized Signatory

Communa Just

Laiju P.N.
Laboratory Head
Authorized Signatory

The results are related only to the samples submitted for analysis and this test report shall not be reproduced except in full, without the written approval of the laboratory.

### Standards Environmental & Analytical Laboratories

Approval: "A" Grade Laboratory approved by Kerala State Pollution Control Board.

'Standards' Bldg. No: 338/A,B,C,D,E (Behind BPCL Petrol Pump), Edayar, Muppathadam P.O., Ernakulam Dist.-683 110 Tel. 0484-2546660, 93872 72402, 90743 41443, Web: www.sealabs.in, E-mail: seaalab@gmail.com

# **Standards**

### TEST REPORT

Test Report No: 231219/R035	Date: 23-12-2023	Page 2 of 2
-----------------------------	------------------	-------------

TEST RESULTS- CHEMICAL DISCIPLINE						
Sl. No.	PARAMETERS	TEST METHOD  IS 3025 (Part 46): 1994	UNIT mg/L	RESULT	Requirement as per Acceptable Limit of IS 10500: 2012	
9	Magnesium as Mg			2.92	30 (Max)	
10	Chloride as Cl	IS 3025 (Part 32): 1988	mg/L	16.1	250 (Max)	
11	Total Alkalinity as CaCO <sub>3</sub>	IS 3025 (Part 23): 1986	mg/L	15.9	200 (Max)	
12	Iron as Fe	IS 3025 (Part 53): 2003	mg/L	0.19	1 (Max)	
13	Sulphate as SO <sub>4</sub>	IS 3025 (Part 24): 1986	mg/L	4.25	200 (Max)	

TEST RESULTS – BIOLOGICAL DISCIPLINE					
S1.No.	PARAMETERS	TEST METHOD	UNIT	RESULT	Requirement as per Acceptable Limit of IS 10500: 2012
1	Total Coliform Bacteria	IS 15185 : 2016		Absent/100 ml	Absent/100 ml
2	E coli	IS 15185 : 2016	2222	Absent/100 ml	Absent/100 ml

Remarks:

\*\*\*End of Report\*\*\*





Remya B.
TM-Biological
Authorized Signatory

Laiju P.N.
Laboratory Head
Authorized Signatory

The results are related only to the samples submitted for analysis and this test report shall not be reproduced except in full, without the written approval of the laboratory.

### Standards Environmental & Analytical Laboratories

Approval: "A" Grade Laboratory approved by Kerala State Pollution Control Board.

'Standards' Bldg. No: 338/A,B,C,D,E (Behind BPCL Petrol Pump), Edayar, Muppathadam P.O., Ernakulam Dist.-683 110

Tel. 0484-2546660, 93872 72402, 90743 41443, Web: www.sealabs.in, E-mail: seaalab@gmail.com

**Result of Water** 

RUBBER & GARDEN NURSERY (Approved by Govt. of Kerala) KELAKAM, ERATTATHODE		To, John Cheorge Madellyng malt Mada szerry		
No. 7	9	Dat	e volobla	0.2
Rate	Particulars	Qty	Amount	
	0622	25	4000	
	Ees Ebyrious	25	6000	
			100	
				_
		,a 1		_
	THE REAL PROPERTY.			
			-	
B 1			,	
-		TOTAL	10000	-

Plant bill